


253.858.7802 915 26th Ave. NW Ste. C-2 Gig Harbor, WA 98335 jim@tacomasigncompany.com

- \bullet This is your opportunity to PROOF our work! $\, \odot \,$
- Please Review ALL information CAREFULLY!
- Client is RESPONSIBLE for final graphics.

Approval of submitted plans is not an approval of omissions or oversight by this office or noncompliance with any applicable regulations of local government. The contractor is responsible for making sure that the building complies with all applicable building codes and regulations of the local government.

Building Sign



128"W

Tenant Frontage is 29'2". This measure has been verified by both the tenant and the landlord. The updated sign dimensions are 128" x 32.5", which consitutes a square footage of 28.9 sqft.

BUILDING PERMIT 2018 CODES

- 13.25" high Channel Letters
- 3" Black Returns, Black Trim



	City of Puyallup Building REVIEWED FOR COMPLIANCE			
	DL 03/28	eahy 8/2023 07 PM		
	STATE OF	PUYALIDA WASHINGO		
City of Puyallup velopment & Permitting Services ISSUED PERMIT				
Building		Planning	3	
Engineering		Public Wo	rks	

Client : Athena's Battle

Proof : Bldg Sign

Date: 01/23/23 Estimate: 1636 Material:

Size:

Qty : 1

Version # : 5

Signature: ______Approved By: _____

Date: _

☐ Approved (with revisions)

PRSG20230131

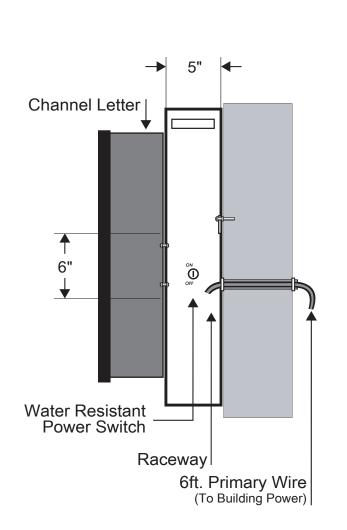
☐ New Proof

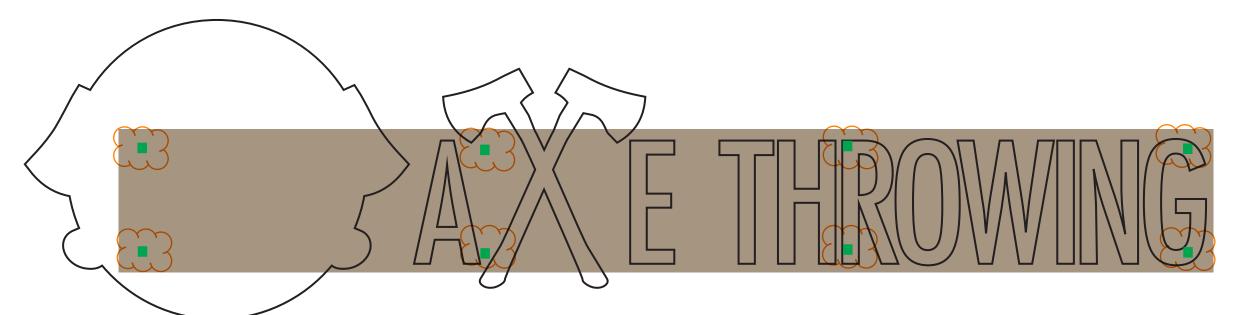


253.858.7802 915 26th Ave. NW Ste. C-2 Gig Harbor, WA 98335 jim@tacomasigncompany.com

- This is your opportunity to PROOF our work! ◎
- Please Review ALL information CAREFULLY!
- Client is RESPONSIBLE for final graphics.

Building Sign





Green dots show the locations where the raceway will be anchored to the building. Anchors will be $1/4" \times 1 \ 3/4" \ S/S$ Concrete Anchor Screws.

RACEWAY SIDE VIEW

City of Puyallup Development & Permitting Services ISSUED PERMIT				
Building	Planning			
Engineering	Public Works			
Fire	Traffic			

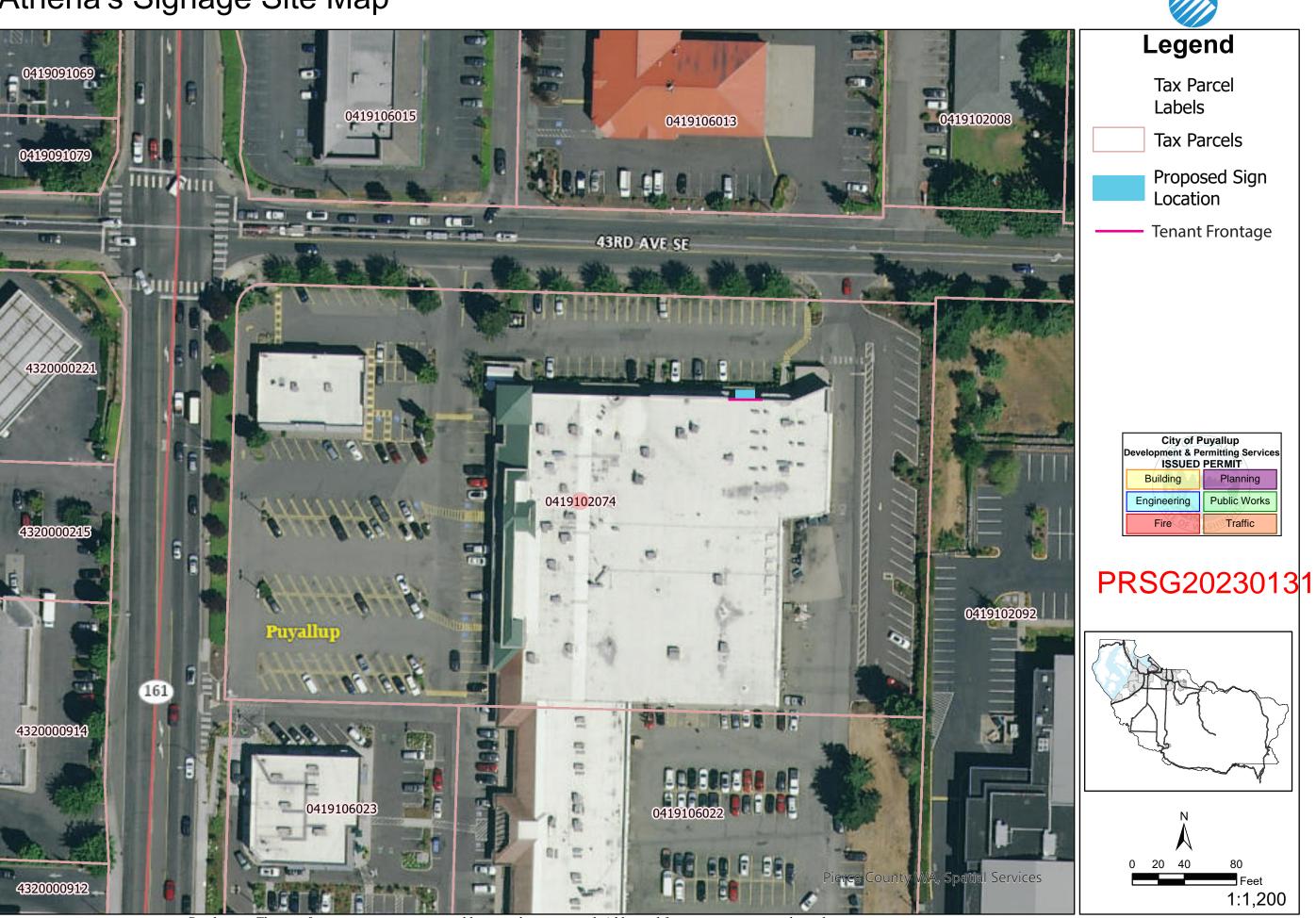
☐ Approved

Client : Athena's Battle Material : Signature: _____

Proof : Bldg Sign Size : Approved By: _____ □ Approved Date : 01/23/23 Oty : 1 Date : _____ (with revisions)

Athena's Signage Site Map





Disclaimer: The map features are approximate and have not been surveyed. Additional features not yet mapped may be present. Pierce County assumes no liability for variations ascertained by formal survey.

Date: 2/6/2023 12:51 PM

1:1,200

Public Works